NOTICE OF MEETING CITY OF SOUTH PADRE ISLAND SHORELINE TASK FORCE



NOTE: One or more members of the City of South Padre Island City Council may attend this meeting; if so, this statement satisfies the requirements of the OPEN MEETINGS ACT.

NOTICE IS HEREBY GIVEN THAT THE SHORELINE TASK FORCE OF THE CITY OF SOUTH PADRE ISLAND, TEXAS, WILL HOLD A MEETING ON:

MONDAY, AUGUST 13, 2018

3:00 p.m. at the Municipal Building, CITY Council Chambers, 2nd Floor 4601 Padre Boulevard, South Padre Island, Texas

- I. Call to Order.
- 2. Pledge of Allegiance.
- 3. Public Comments and Announcements: This is an opportunity for citizens to speak to Task Force relating to agenda or non-agenda items. Speakers are required to address the Shoreline Task Force at the podium and give their name before addressing their concerns. [Note: State law will not permit the Shoreline Task Force to discuss debate or consider items that are not on the agenda. Citizen Comments may be referred to City Staff or may be placed on the agenda of a future Shoreline Task Force meeting]
- 4. Approval of the July 23, 2018 meeting minutes.
- 5. Discussion on PowerPoint Presentation on the Shoreline Department Projects. (B Hill)
 - Nearshore Berm Nourishment
 - Overview of Particle Tracing Study
 - Beach Access Mat Maintenance Protocol Mapping Results
- 6. Adjournment.

PATED THIS THE 8TH DAY OF AUGUST 2018.

Susan Hill, City Secretary

SHORELINE TASK FORCE OF THE CITY OF SOUTH PADRE ISLAND, TEXAS IS A TRUE AND CORRECT COPY OF SAID NOTICE AND THAT I POSTED A TRUE AND CORRECT COPY OF SAID NOTICE ON THE BULLETIN BOARD AT CITY HALL/MUNICIPAL BUILDING ON AUGUST 8, 2018 AT/OR BEFORE 3:00 P.M. AND REMAINED SO POSTED CONTINUOUSLY FOR AT LEAST 72 HOURS PRECEDING THE SCHEDULED TIME OF SAID MEETING.

Susan Hill, City Secretary

THIS FACILITY IS WHEELCHAIR ACCESSIBLE, AND ACCESSIBLE PARKING SPACES ARE AVAILABLE. REQUESTS FOR ACCOMMODATIONS OR INTERPRETIVE SERVICES MUST BE MADE 48 HOURS PRIOR TO THIS MEETING. PLEASE CONTACT BUILDING OFFICIAL, DAVID TRAVIS; ADA DESIGNATED RESPONSIBLE PARTY AT (956) 761-8103.

CITY OF SOUTH PADRE ISLAND SHORELINE TASKFORCE MEETING AGENDA REQUEST FORM

MEETING DATE:	August 13, 2018	
NAME & TITLE:	Brandon Hill, Shoreline Director	
DEPARTMENT:	Shoreline Department	
ITEM		
Approval of July 23,	2018 regular meeting minutes.	
ITEM BACKGROUND		
BUDGET/FINANCIAL	SUMMARY	
None		
COMPREHENSIVE PL	AN GOAL	
LEGAL REVIEW		
Sent to Legal: Approved by Legal:	YES: YES:	NO: NO:
Approved by Legal.	113.	110.
Comments:		
RECOMMENDATION	S/COMMENTS	

MINUTES CITY OF SOUTH PADRE ISLAND SHORELINE TASK FORCE

MONDAY, JULY 23, 2018

I. Call To Order.

The Shoreline Task Force of the City of South Padre Island, Texas held a regular meeting on Monday, July 9, 2018, at the Municipal Complex Building, 2nd Floor, 4601 Padre Boulevard, South Padre Island Texas. Chairman Neil Rasmussen called the meeting to order at 3:32 p.m. A quorum was present: Task Force Members Ms. Norma Trevino, Mr. Robert Nixon, Mr. Troy Giles, and Mr. Stormy Wall; Ms. Thoren Thorbjørnsen and Ms. Virginia Guillot were absent.

City staff members present were: City Manager Susan Guthrie, Assistant City Manager Darla Jones, Shoreline Department Director Brandon Hill, and Shoreline Program Coordinator Jose Manuel Aguilar.

II. Pledge of Allegiance.

Chairman Neil Rasmussen led the Pledge of Allegiance.

III. Public Comments And Announcements:

No public comments and announcements were given at this time.

IV. Approval of the July 9, 2018 Meeting Minutes.

Task Force Member Robert Nixon made a motion, seconded by Task Force Member Norma Trevino to approve the meeting minutes as submitted. Motion carried unanimously.

V. Discussion on PowerPoint presentation of the Shoreline Department projects. (B Hill)

- Nearshore Berm Nourishment
- Overview of Particle Tracing Study

Shoreline Department Director Brandon Hill presented to the Task Force on the topics.

VI. Discussion and action to cancel regular Shoreline Task Force meetings scheduled for August 27, 2018, and December 24, 2018. (B. Hill)

Task Force Member Troy Giles made a motion, seconded by Task Force Member Robert Nixon to approve the cancelation of Shoreline Task Force regular meetings scheduled for August 27, 2018 and December 24, 2018. Motion carried unanimously.

VII. Discussion and action to recommend approval of a resolution supporting the submission of the application for state assistance from the Beach Maintenance Reimbursement fund for the Fiscal Year 2018/19 to City Council. (B. Hill)

Task Force Member Robert Nixon made a motion, seconded by Task Force Member Norma Trevino to recommend approval of a resolution supporting the submission of the application for state assistance from the Beach Maintenance Reimbursement fund for the Fiscal Year 2018/19 to City Council. Motion carried unanimously.

VIII. Discussion and action to recommend approval of a resolution that establishes rental charges for beach cleaning equipment and labor to be used for the City's Beach Maintenance Reimbursement submissions to City Council. (B. Hill)

Task Force Member Robert Nixon made a motion, seconded by Task Force Member Norma Trevino to recommend approval of a resolution that establishes rental charges for beach cleaning equipment and labor to be used for the City's Beach Maintenance Reimbursement submissions to City Council. Motion carried unanimously.

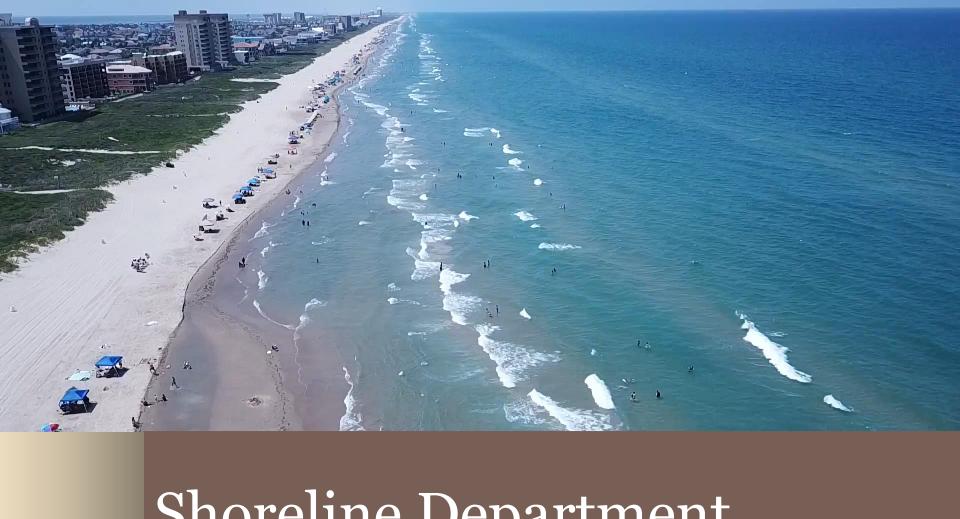
IX. ADJOURNMENT.

There being no further business, Chairman	n Rasmussen adjourned the meeting at 3:55	p.m
Jose Aguilar, Program Coordinator	Neil Rasmussen, Chairman	

CITY OF SOUTH PADRE ISLAND SHORELINE TASKFORCE MEETING AGENDA REQUEST FORM

MEETING DATE:	: August 13, 2018		
NAME & TITLE:	Brandon Hill, Shoreline Director		
DEPARTMENT:	Shoreline Department		
ITEM			
Nearshore BernOverview of Pa	•	Shoreline Department Projects. (Hill)
ITEM BACKGROUND			
BUDGET/FINANCIAL	SUMMARY		
None			
COMPREHENSIVE PL	AN GOAL		
dunes, wetlands, La sustainable use and en	hall ensure protection and conse guna Madre waterfront and njoyment by future generations	ervation of natural resources, such as native flora and fauna, allowing s. com both natural and artificial erosion	for their
LEGAL REVIEW			
Sent to Legal: Approved by Legal:	YES: YES:	NO: <u>X</u> NO: <u>X</u>	
Comments:			

RECOMMENDATIONS/COMMENTS



Shoreline Department

Project Review

Ongoing Efforts

- Nearshore Berm Nourishment
- □ Tracer Study
- Access Mat Mapping



408,000 Cubic Yards

 The Manson Co. hopper dredge Bayport has completed it's mission




Berm Bathymetry

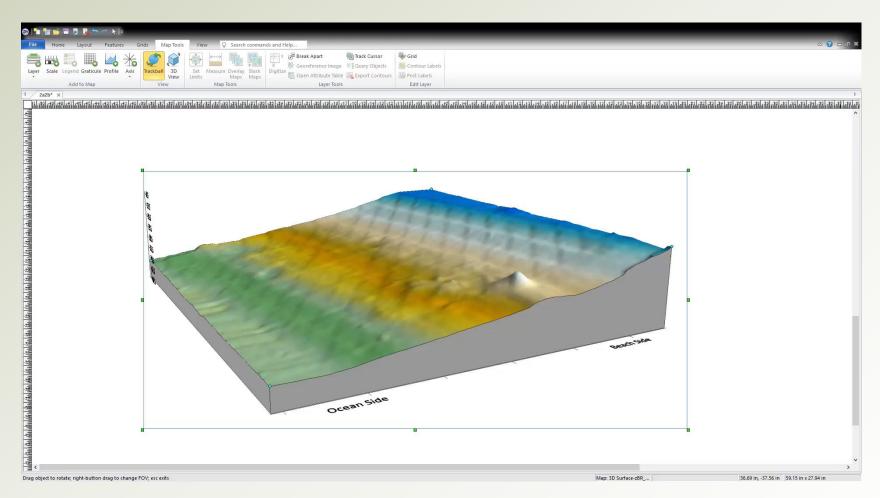
Before

16578 16574 16572

After




Berm Bathymetry




Beach Conditions

Placement Area 2A/2B

Drone Footage Taken 7/25/2018





Particle Tracing Partners














Tracer Sand



Tracer Sand



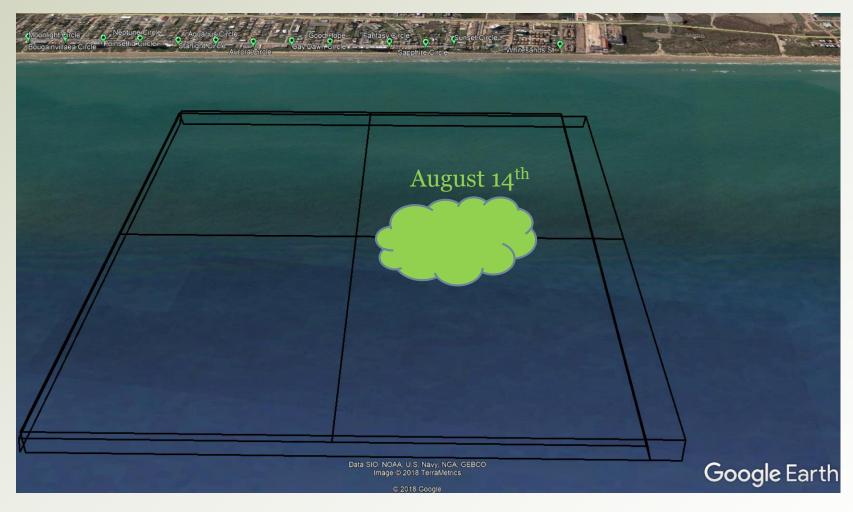
- □ Quantity 4,400 lbs.
- Size: 190 microns (matches our sand perfectly)
- □ Color: chartreuse
- Applied signatures:
 Fluorescent color and ferrimagnetism.

MV. Isabella operated by Breakaway Cruises



Figure 4. The vessel (the MV. Isabella) to be used for tracer deployment.

Study Area



Study Area

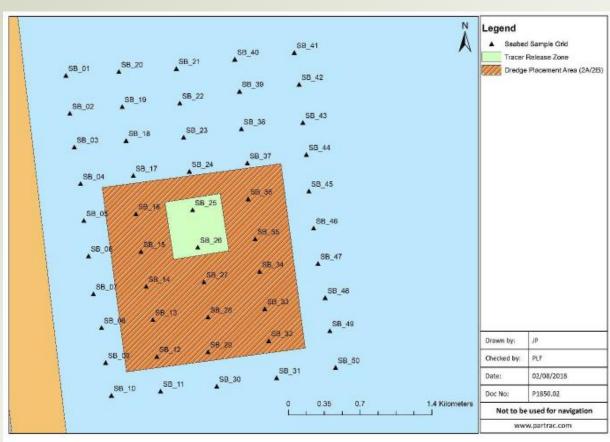


Figure 7. The proposed seabed (offshore) sample locations. The sample numbers correspond to the numbers detailed in Table 5.

Study Area

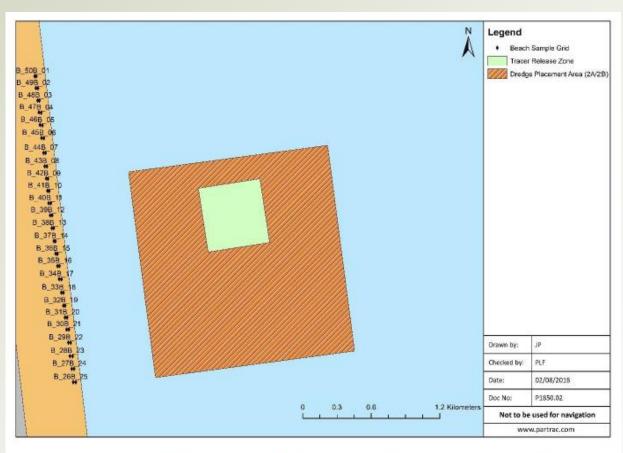


Figure 8. The proposed beach (onshore) sample locations. The numbers detailed correspond to the sample numbers detailed in Table 6.

USGS Sentinel V20



USGS Sentinel V20



Timeline

8/14/2018

- •USACE finishes berm
- •PARTRAC deploys tracer
- •USGS deploys sensors
- •Interim reports following samples
- •USGS, A&M, USACE, PARTRAC, and SPI data being constantly exchanged and reported on

8/15/2019

- •Sediment sampling complete
- •Final data analysis begins

2/12/2010

•USACE & USGS final report

2/1/2020

•SPI final report

7/30/2021

• Joint Scientific Publication

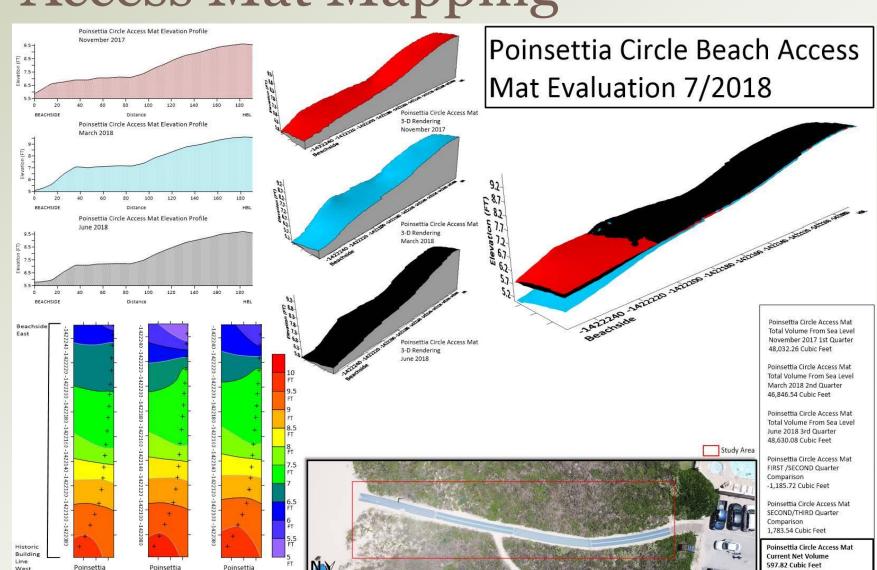
Sampling Timeline

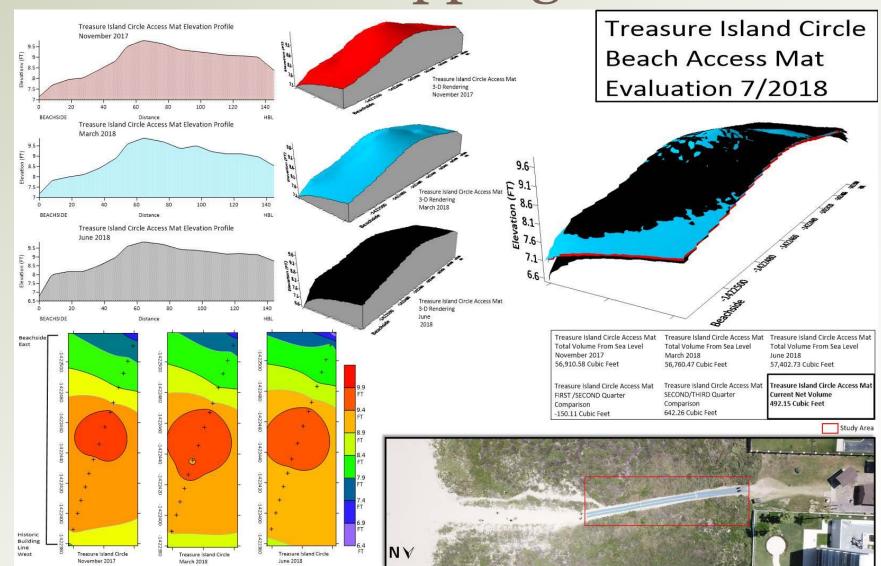
Date	Task
8/13/18	Pre-sampling survey, offshore and onshore
8/14/18	Tracer deployment
8/15/18	Offshore sampling campaign 1
8/16/18	Onshore sampling campaign 1
8/17/18	Offshore sampling campaign 2
8/18/18	Onshore sampling campaign 2
8/19/18	Offshore sampling campaign 3
8/20/18	Onshore sampling campaign 3
8/21/18	Offshore sampling campaign 4
8/22/18	Onshore sampling campaign 4

November 2017

March 2018

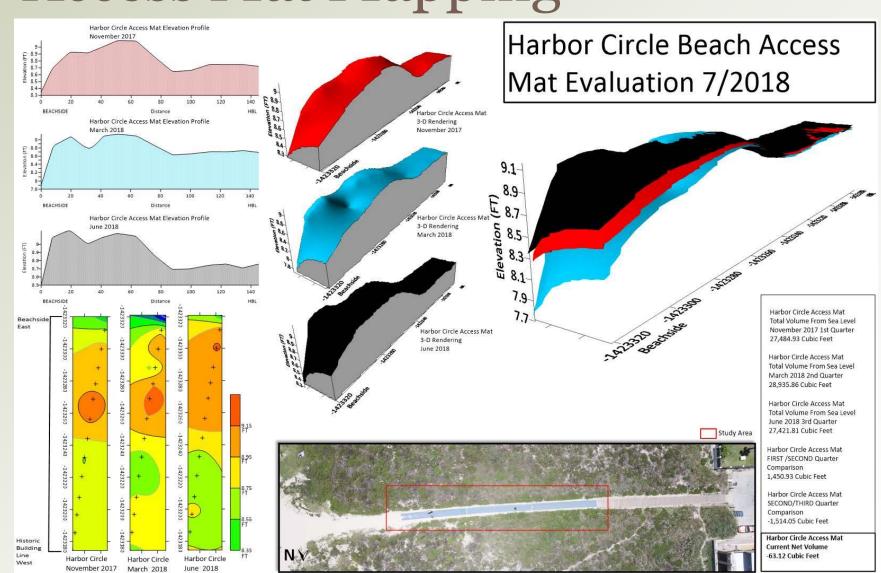
June 2017

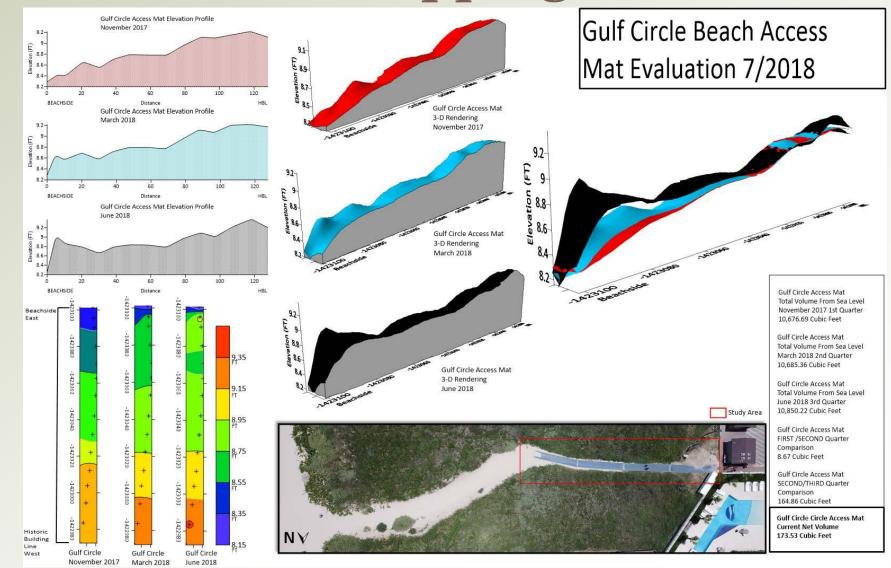


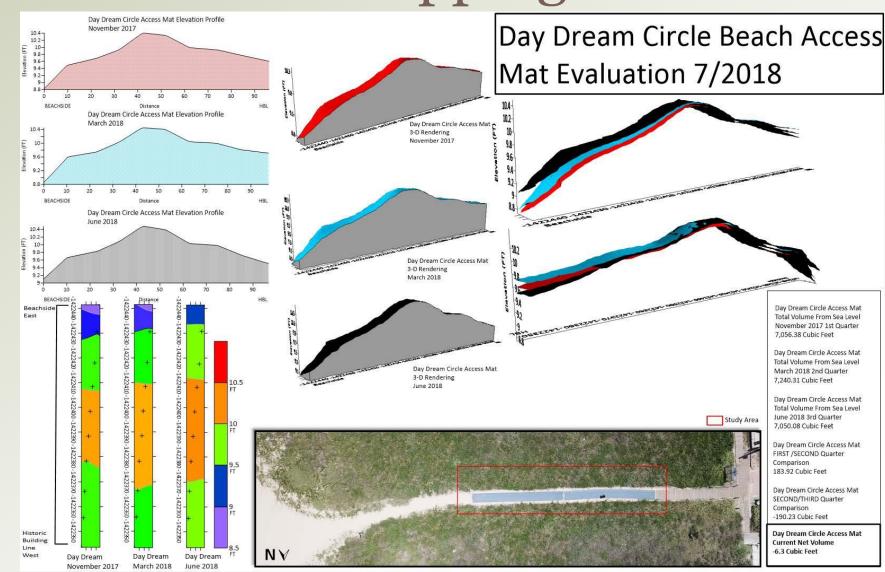


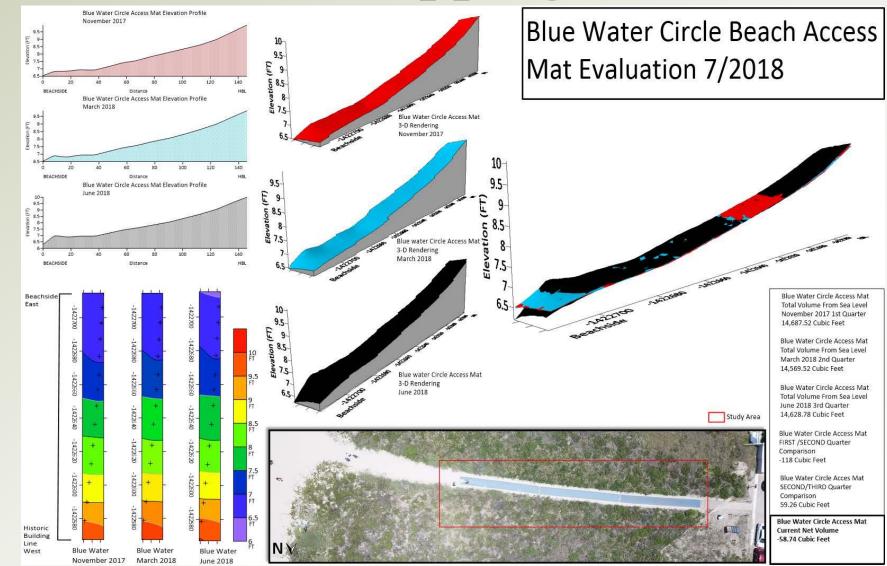
June 2018

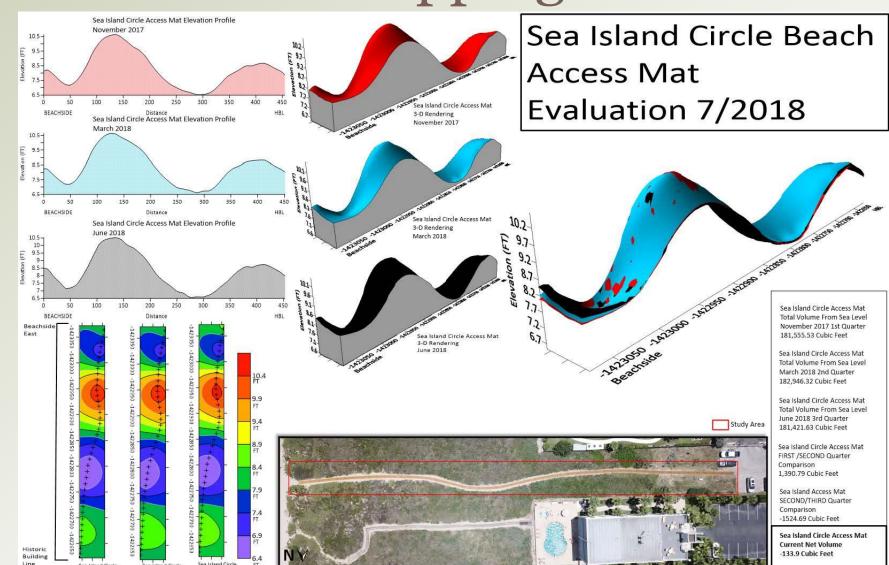
March 2018

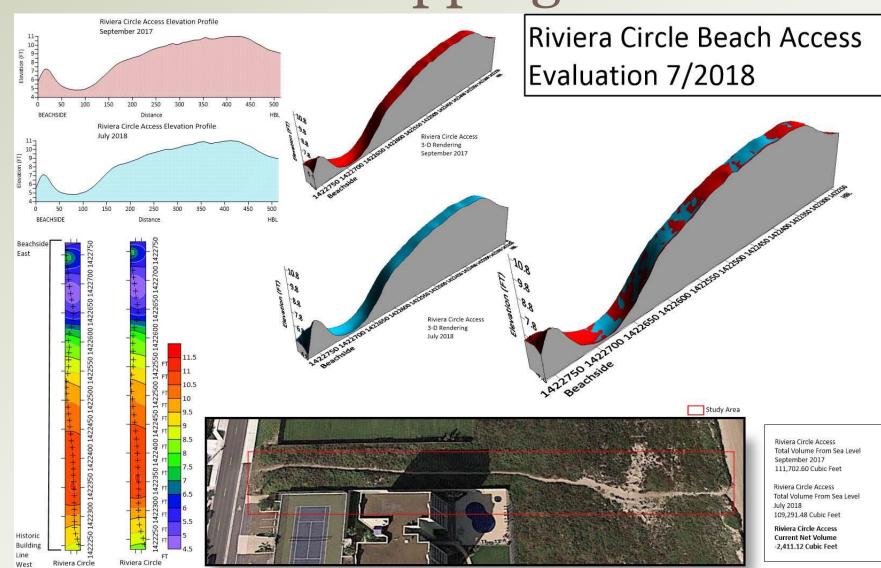


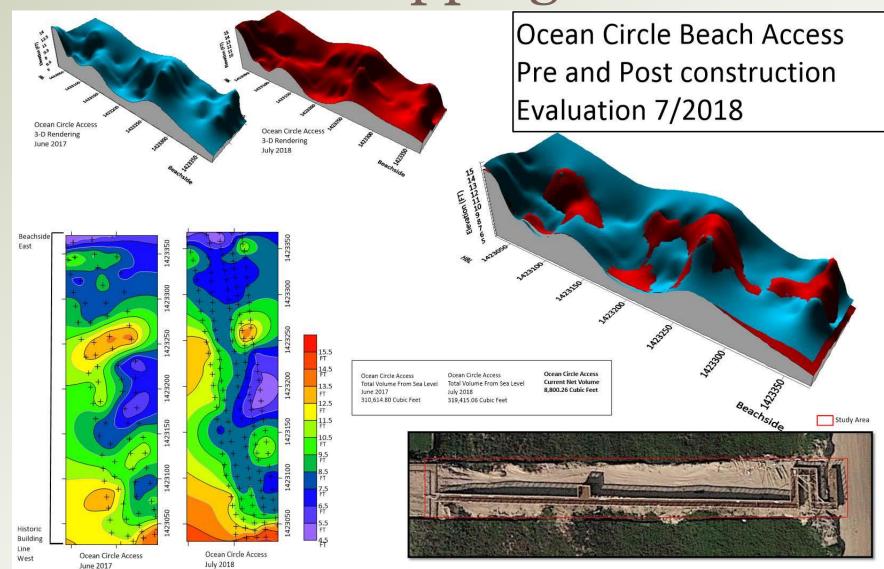












Name	Access Type	Net Volume over ≈ 9 Months (Cubic Feet)
Harbor Circle	Access Mat	-63.12
Gulf Circle	Access Mat	173.53
Sea Island Circle	Access Mat	-133.90
Blue Water Circle	Access Mat	-58.74
Treasure Island Circle	Access Mat	492.15
Day Dream Circle	Access Mat	-6.30
Poinsettia Circle	Access Mat	597.82
Riviera Circle	No Improvement	-2,411.12
Ocean Circle	Walkover	8,800.26

[&]quot;Blue Text" indicates the accesses used as control

^{*}Shoreline Staff feels that no broad conclusions should be drawn until at least two years of data have been collected

Thank you

