#### NOTICE OF MEETING CITY OF SOUTH PADRE ISLAND SHORELINE TASK FORCE

NOTE: One or more members of the City of South Padre Island City Council may attend this meeting; if so, this statement satisfies the requirements of the OPEN MEETINGS ACT.

NOTICE IS HEREBY GIVEN THAT THE SHORELINE TASK FORCE OF THE CITY OF SOUTH PADRE ISLAND, TEXAS, WILL HOLD A MEETING ON:

#### **MONDAY, JUNE 25, 2018**

3:00 p.m. at the Municipal Building, City Council Chambers, 2<sup>nd</sup> Floor 4601 Padre Boulevard, South Padre Island, Texas

- 1. Call to Order.
- 2. Pledge of Allegiance.
- 3. Public Comments and Announcements: This is an opportunity for citizens to speak to Task Force relating to agenda or non-agenda items. Speakers are required to address the Shoreline Task Force at the podium and give their name before addressing their concerns. [Note: State law will not permit the Shoreline Task Force to discuss debate or consider items that are not on the agenda. Citizen Comments may be referred to City Staff or may be placed on the agenda of a future Shoreline Task Force meeting]
- 4. Approval of the June 11, 2018 meeting minutes.
- 5. Discussion on PowerPoint presentation of Shoreline Department Projects (Hill).
  - Nearshore Berm nourishment
  - Overview of Particle Tracing Study
  - Mobi-mat maintenance and monitoring
- 6. Discussion on PowerPoint presentation of bayside access and street ends. (Hill)
- 7. Adjournment

DATED THIS THE 20 TH DAY OF JUNE 2018

Susan Hill, City Secretary

THE UNDERSIGNED AUTHORITY, DO HEREBY CERTIFY THAT THE ABOVE NOTICE OF MEETING OF THE SHORELINE TASK FORCE OF THE CITY OF SOUTH PADRE ISLAND, TEXAS IS A TRUE AND CORRECT COPY OF SAID NOTICE AND THAT I POSTED A TRUE AND CORRECT COPY OF SAID NOTICE ON THE BULLETIN BOARD AT CITY HALL/MUNICIPAL BUILDING ON JUNE 20TH, 2018 AT/OR BEFORE 5:00 P.M. AND REMAINED SO POSTED CONTINUOUSLY FOR AT LEAST 72 HOURS PRECEDING THE SCHEDULED TIME OF SAID MEETING.

Susan Hill, City Secretary

THIS FACILITY IS WHEELCHAIR ACCESSIBLE, AND ACCESSIBLE PARKING SPACES ARE AVAILABLE. REQUESTS FOR ACCOMMODATIONS OR INTERPRETIVE SERVICES MUST BE MADE 48 HOURS PRIOR TO THIS MEETING. PLEASE CONTACT BUILDING OFFICIAL, DAVID TRAVIS; ADA DESIGNATED RESPONSIBLE PARTY AT (956) 761-8103.



#### CITY OF SOUTH PADRE ISLAND SHORELINE TASKFORCE MEETING AGENDA REQUEST FORM

<b>MEETING DATE:</b>	June 25, 2018
NAME & TITLE:	Brandon Hill, Shoreline Director
<b>DEPARTMENT:</b>	Shoreline department
ITEM	
Approval of June 11,	2018 regular meeting minutes.
ITEM BACKGROUND	
None	SUMMARY
COMPREHENSIVE PL	AN GOAL
LEGAL REVIEW	
Sent to Legal: Approved by Legal:	YES: NO: YES: NO:
Comments:	
RECOMMENDATION	S/COMMENTS

#### MINUTES CITY OF SOUTH PADRE ISLAND SHORELINE TASK FORCE

#### **MONDAY, JUNE 11, 2018**

#### I. Call to Order.

The Shoreline Task Force of the City of South Padre Island, Texas held a regular meeting on Monday, June 11, 2018, at the Municipal Complex Building, 2<sup>nd</sup> Floor, 4601 Padre Boulevard, South Padre Island Texas. Chairman Neil Rasmussen called the meeting to order at 3:00 p.m. A quorum was present: Task Force Members Norma Trevino, Thoren Thorbjørnsen, Virginia Guillot and Stormy Wall and were present at the meeting; Troy Giles and Robert Nixon were absent.

City staff members present were: Shoreline Management Director Brandon Hill, Shoreline Program Coordinator Jose Manuel Aguilar, and Assistant City Manager Darla Jones.

#### II. Pledge of Allegiance.

Mr. Neil Rasmussen led the Pledge of Allegiance.

#### III. Public Comments and Announcements.

No public comments were heard.

#### IV. Approval of the May 21, 2018 meeting minutes.

Task Force Member Norma Trevino made a motion to approve the May 21, 2018 meeting minutes, seconded by Stormy Wall. The motion passed unanimously.

## V. Discussion and possible action on PowerPoint presentation on Shoreline Department Projects (Hill).

Mr. Brandon Hill presented a PowerPoint updating the Shoreline Task Force on ongoing Shoreline Department projects: Nearshore Berm nourishment, an Overview of the Particle Tracing Study, Mobi-mat maintenance and monitoring and Back-blading.

The Shoreline Taskforce took no action on the following items: Does the Shoreline Taskforce wish for Shoreline Staff to apply to the GLO for a Mobi-mat Access to be managed in this manner?, and Does the Shoreline Taskforce wish for Shoreline Staff to apply to the GLO for an area of beach to be back-bladed?

# VI. Discussion and action to recommend to City Council the approval of a Beach and Dune Permit for 5108 Gulf Boulevard South Padre Island Texas. (Hill)

Task Force Member Thoren Thorbjørnsen made a motion to deny the Beach and Dune application for 5108 Gulf Blvd, seconded by Stormy Wall. The motion passed unanimously.

# VII. Discussion and action to recommend to City Council the approval of a Beach and Dune Permit for 310 Padre Boulevard South Padre Island Texas. (Hill)

Task Force Member Thoren Thorbjørnsen made a motion to deny the Beach and Dune application for 310 Padre Blvd, seconded by Stormy Wall. The motion passed unanimously.

# VIII. Discussion and action to recommend to City Council restroom facility solutions, taking into consideration the restroom-focused sub-committees recommendation. (Hill)

Task Force Member Stormy Wall made a motion to recommend to City Council restroom facility solutions brought forth by the restroom-focused sub-committee, seconded by Norma Trevino. The motion passed unanimously.

### IX. Discussion and action to recommend to City Council proposed Coastal Management Program Pre-applications. (Hill)

Task Force Member Thoren Thorbjørnsen made a motion to recommend to City Council the proposed Coastal Management Program Pre-applications, seconded by Norma Trevino. The motion passed unanimously.

# X. Discussion and action to recommend to City Council granting staff permission to enter into contract with Peter A. Ravella Consulting for the remainder of the 2017-2018 fiscal year. (Hill)

Task Force Member Thoren Thorbjørnsen made a motion to recommend to City Council to grant staff permission to enter into contract with Peter A. Ravella Consulting for the remainder of the 2017-2018 fiscal year, seconded by Virginia Guillot. The motion passed unanimously.

### XI. Adjournment

There being no further business,	, Task Force Chairman Neil Rasmussen adjourne	ed the meeting
at 4:40 p.m.		

Jose Aguilar, Program Coordinator

Neil Rasmussen, Taskforce Chairman

#### CITY OF SOUTH PADRE ISLAND SHORELINE TASKFORCE MEETING AGENDA REQUEST FORM

<b>MEETING DATE:</b>	June 25, 2018
NAME & TITLE:	Brandon Hill, Shoreline Director
<b>DEPARTMENT:</b>	Shoreline department
ITEM	
(Hill).  • Nearsl • Overv	ible Action on PowerPoint presentation on Shoreline Department Projects hore Berm nourishment iew of Particle Tracing Study mat maintenance and monitoring
ITEM BACKGROUND	
BUDGET/FINANCIAL	SUMMARY
None	
COMPREHENSIVE PI	AN GOAL
dunes, wetlands, La sustainable use and en	d Resources hall ensure protection and conservation of natural resources, such as beaches aguna Madre waterfront and native flora and fauna, allowing for their njoyment by future generations. and dunes shall be protected from both natural and artificial erosion.
LEGAL REVIEW	
Sent to Legal: Approved by Legal:	YES: NO:X NO:X

Comments:

RECOMMENDATIONS/COMMENTS



# Shoreline Department

Project Review

# Ongoing Efforts


- Nearshore Berm Nourishment
- □ Tracer Study
- Mobi-mat Maintenance and Monitoring

# Nearshore Berm Nourishment 60% complete

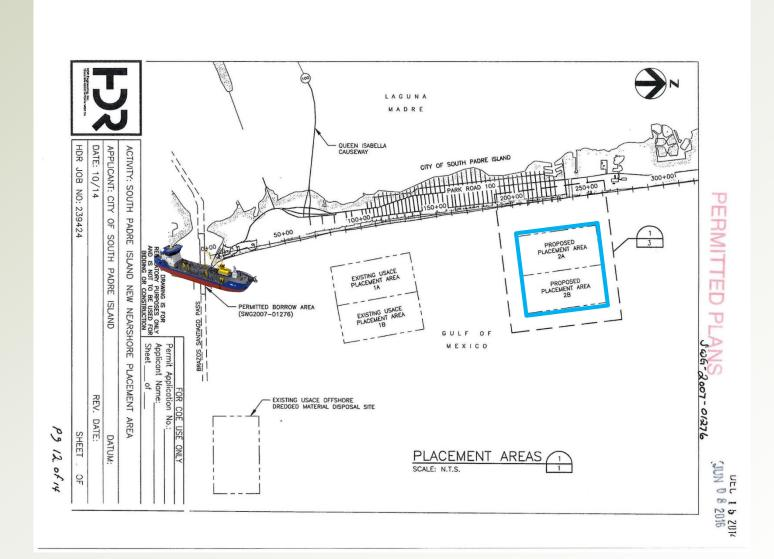


# Projected 500,000 Cubic Yards

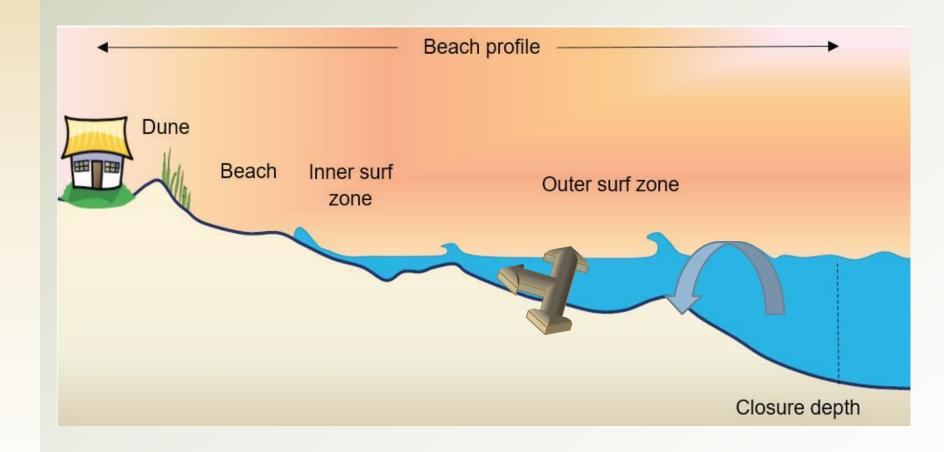
- □ Manson Co. Bayport
- Hopper dredge
- □ Lower draft = closer to shore!



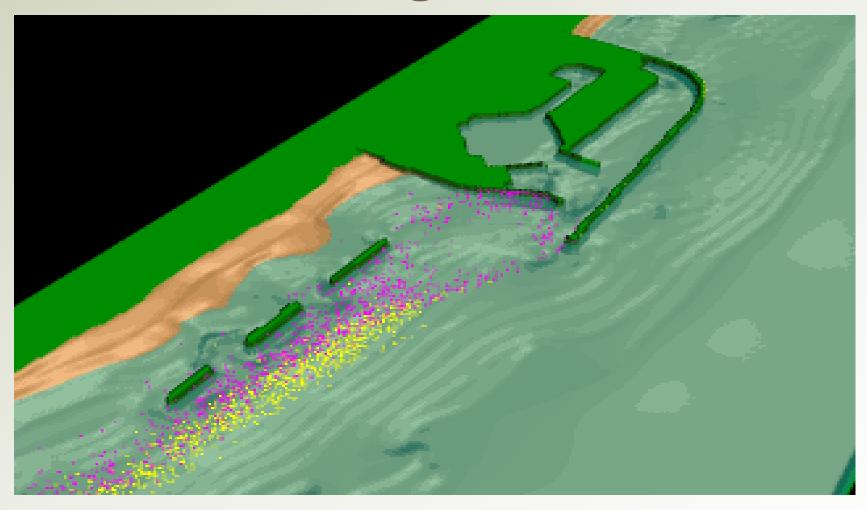
# Tracing Study Overview




# Nearshore Berm Nourishment



# Particle Tracing



## **Partners**





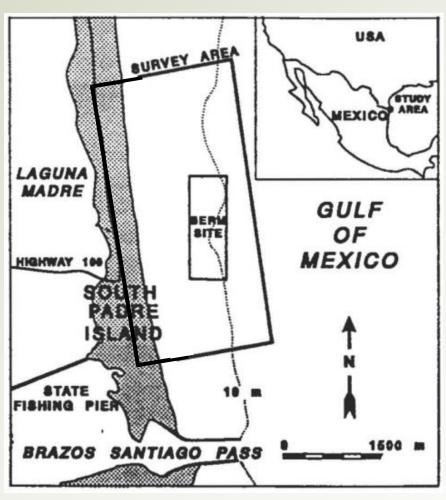








# Study Area



# Timeline

8/15/2018

- •USACE finishes berm
- •PARTRAC deploys tracer
- •USGS deploys sensors
- •Interim reports following samples
- •USGS, A&M, USACE, PARTRAC, and SPI data being constantly exchanged and reported on

8/15/2019

- •Sediment sampling complete
- •Final data analysis begins

2/12/201

•USACE & USGS final report

2/1/2020

•SPI final report

7/20/2021

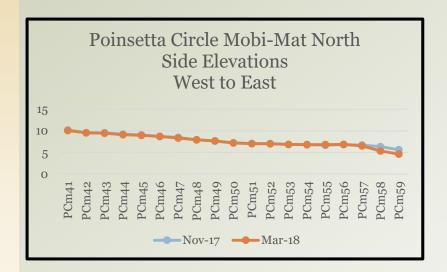
• Joint Scientific Publication

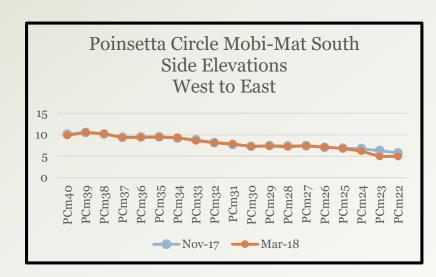
# Mobi-mat maintenance and monitoring

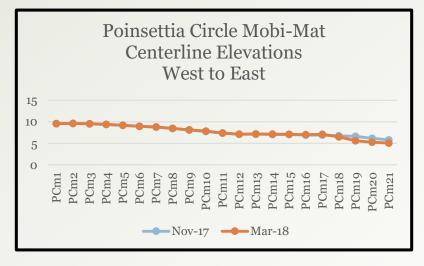
□ Next round of surveys scheduled for 6/11-6/14 (Quarterly)

Updated results to follow

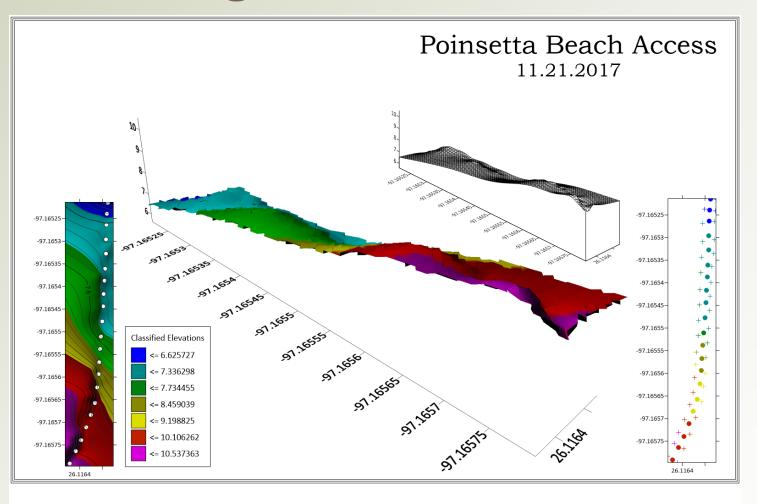
# Mobi-mat maintenance and monitoring







# Mobi-mat maintenance and monitoring



Surfer Pro 3D Modeling Software

Thank you



#### CITY OF SOUTH PADRE ISLAND SHORELINE TASKFORCE MEETING AGENDA REQUEST FORM

<b>MEETING DATE:</b>	June 25, 2018	
NAME & TITLE:	Brandon Hill, Shoreline Director	
<b>DEPARTMENT:</b>	Shoreline department	
ITEM		
Discussion on Power	Point presentation of bayside access and street ends. (Hill)	
ITEM BACKGROUND		
BUDGET/FINANCIAL	SUMMARY	
None		
COMPREHENSIVE PL	AN GOAL	
Chapter III. Parks and Resources GOAL 1: The City shall ensure protection and conservation of natural resources, such as beaches, dunes, wetlands, Laguna Madre waterfront and native flora and fauna, allowing for their sustainable use and enjoyment by future generations.  Objective 1.1 Beach and dunes shall be protected from both natural and artificial erosion.		
LEGAL REVIEW		
Sent to Legal: Approved by Legal:	YES: NO:X NO:X	
Comments:		

RECOMMENDATIONS/COMMENTS

# South Padre Island Bayside Access

## PALM STREET



**Zoning: Commercial** 

Environment: Oyster beds and bay


grass

Access Type: Ramp -

Potential Plans: Hanson Engineering is currently developing plans to refurbish

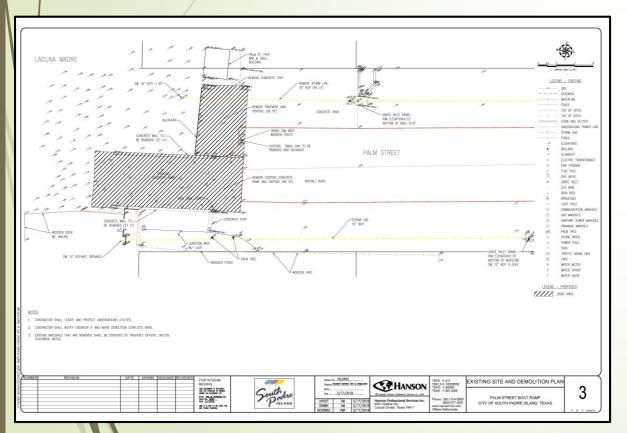
and expand the area.



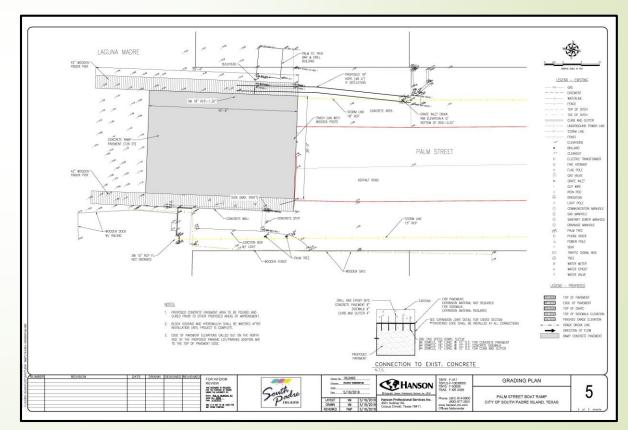


## PALM STREET

### Current Status of Boat Ramp



### Draft Boat Ramp Expansion



## CORRAL STREET



**Zoning: Commercial** 

Environment: Oysters and bay grass

Access Type: bulkhead

Potential Plans: RESTORE Grant

funding distribution is years away.

TCEQ Estimates around 2020-2021 at

the earliest






## SHEEPSHEAD STREET



**Zoning: Commercial** 

Environment: bay grass- heavily silted





## POMPANO STREET



**Zoning: Commercial** 

Environment: Bay grass and oyster beds





## TARPON STREET



**Zoning: Commercial** 

Environment: Oyster beds and bay grass



## MARLIN STREET



**Zoning: Commercial** 

Environment: Oyster beds and bay grass

Access Type: Commercial bay step



## DOLPHIN STREET



**Zoning: Commercial** 

Environment: Oyster beds, mangroves,

and bay grass

Access Type: grassy slope access



# ALCAPULCO STREET



Zoning: Residential Environment: N/A



# CAMPECHE STREET



Zoning: Residential Environment: N/A



## BAHAMA STREET



Zoning: Residential Environment: N/A

## ATOL STRET



Zoning: Residential

Environment: N/A- Thompkins Channel



## RETAMA STREET



Zoning: Residential

**Environment: Thompkins** 

Channel



# MESQUITE STREET



Zoning: Residential

Environment: Oysters bay grass






### HUISACHE STREET




Zoning: Residential

Environment: Mangroves, Oysters, and

Bay Grass





### LANTANA STREET



Zoning: Residential

Environment: Oyster beds, bay grass





#### **OLEANDER STREET**




Zoning: residential

Environment: oysters and bay grass

### GARDENIA STREET



Zoning: Residential Environment: Rip Rap Access Type: Inlet



# HIBISCUS STREET



Zoning: Residential

Environment: Oyster beds, bay grass

and mangroves

### ESPERANZA STREET



Zoning: Residential Environment: N/A

#### SATURN LANE



Zoning: Residential

Environment: Mangroves, bay grass,

oyster beds

Access Type: N/A

## VENUS LANE



**Zoning: Commercial** 

Environment: Mangroves and bay grass

Access Type: N/A

### JUPITER LANE



**Zoning: Commercial** 

Environment: Mangroves and Bay Grass

Access Type: N/A

### MARS LANE



**Zoning: Commercial** 

Environment: Mangroves

## CONSTELLATION DRIVE



**Zoning: Commercial** 

Environment: Mangroves

### CAPRICORN DRIVE



Zoning: Residential

Environment: Oysters, mangrove,

bay grass

## ARIES DRIVE



Zoning: Commercial

Environment: Mangroves, Bay Grass &

Oyster Beds

## POLARIS DRIVE



Zoning: Commercial

Environment: Oyster beds, bay grass

Access Type: Ramp



#### Verna Jean



Zoning: Commercial

Environment: Oyster beds,

mangroves, bay grass

Access Type: Grassy bank

### GEORGIA RUTH DRIVE



**Zoning: Commercial** 

Environment: Mangroves and bay grass

Access Type: Natural grassy bank



### CAROLYN DRIVE



Zoning: Residential

Environment: Mangroves, oyster beds,

bay grass

Access Type: Natural bank

### CORA LEE DRIVE



Zoning: Residential

Environment: Oyster beds, bay grass

Access Type: Steps

